SUPPORT DOCUMENTATION

UTILITY PROVIDER RATES AND CHARGES

HOUSING AUTHORITY OF THE CITY OF McALLEN, TX

Section 8 HCV Program & Energy Efficient

Utility Providers Residential Rates and Charges As of November 2020

INITIAL 2020

ELECTRICITY

Source: CPL Retail Energy

800-322-5563 www.cplretailenergy.com*

000 322 3303	www.cpii ctanciic	193.00111	
Year Round			Price Protection Plan
Base Charge	Per Month	\$4.95	
AEP Texas Central Delivery Charges	Per Month	\$4.27	
Total Monthly Charge	Per Month	\$9.22	
	Tiers*	All	
Energy Charge	Per KWH	0.066	
AEP Texas Central Delivery Charges	Per KWH	0.04293	
Total Energy Charges	Per KWH	0.10893	
Public Utility Gross Receipts Tax	% of Total	0.1667%	
Misc Gross Receipts Tax (pop > 10000)	% of Total	1.997%	
City Tax	% of Total	2%	
Total Taxes	% of Total	4.1637%	

NATURAL GAS

Source: Texas Gas Service

800-700-2089 www.texasgasservice.com*

Year Round			Rio Grande Valley-RS 10
Customer Charge	Per Month	\$17.02	-
	Tiers*	All	
Energy Charge	Per CCF	0.53863	
Energy Efficiency Program Rate	Per CCF	0.0292	
Pipeline Integrity Testing (PIT) Surcharge	Per CCF	0.04128	
Cost of Gas	Per CCF	0.35001	
Total Energy Charges	Per CCF	0.95912	
Public Utility Gross Receipts Tax	% of Total	0.1667%	
Misc Gross Receipts Tax (pop > 10000)	% of Total	1.997%	
City Tax	% of Total	2%	
Franchise Fee	% of Total	5%	
Total Taxes	% of Total	9.1637%	

BOTTLED GAS/PROPANE

Source: Pinnacle Propane

956-425-3669 Call

330 423 3003			Cuii
Year Round			
Fuel Rate	Per Gallon	\$2.35	

Continued...

HOUSING AUTHORITY OF THE CITY OF McALLEN, TX

Section 8 HCV Program & Energy Efficient

WATER, SEWER AND TRASH COLLECTION

Source: McAllen Public Utility

956-681-1600/956-681-4000	www.mcallenpublic	utility.com		& Call
Water				
Water Base Fee	Per Month	\$9.95		
	Tiers*	0-7999	8000-12999	
Water Rate*	Per 1000 Gallons	\$1.45	\$1.75	
Sewer				
Sewer Base Fee	Per Month	\$12.00		
Sewer Rate	Per 1000 Gallons	\$1.70		
Trash Collection (City of McAllen)				
Garbage Collection & Removal	Per Month	\$14.50		
Brush Collection Rate	Per Month	\$4.86		
Recycle Fee	Per Month	\$2.00		
Total Monthly Charges	Per Month	\$21.36		
Sales Tax	% of Total	8.25%		

UTILITY PROVIDER DOCUMENTATION

Texas Taxes Public Utility Gross Receipts Assessment

Public Utility Gross Receipts Assessment

A fee is imposed on each public utility within the jurisdiction of the Public Utility Commission.

Rate Details and Other Information

Rates

Public Utility Gross Receipts Tax:

1/6 of 1% (.001667) of gross receipts from rates charged to the ultimate customers in Texas.

Percentage of gross receipts from business done in incorporated cities and towns, according to population:

Miscellaneous Gross Receipts Tax

- 1,000 to 2,499 = .581% (.00581)
- 2,500 to 9,999 = 1.07% (.0107)
- 10,000 or more = 1.997% (.01997)

Listing of Cities with sales tax for electricity and natural gas - http://www.window.state.tx.us/taxinfo/utility/gas_elec.html

For individual city rates - www.window.state.tx.us/taxinfo/local/city.html

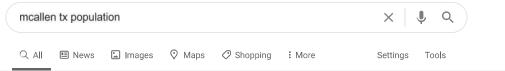
http://www.window.state.tx.us/taxinfo/audit/utility/ch3.htm#nontaxableutil

Nontaxable Utilities

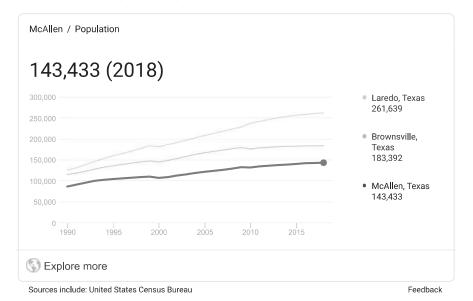
The following types of utilities are exempt from taxation under the Miscellaneous Gross Receipts Tax:

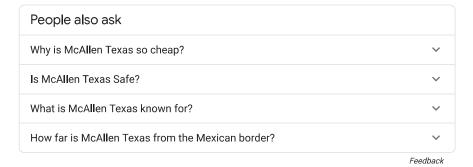
- A plant or utility used for distribution but who does not make retail sales to the ultimate consumer within an incorporated city or town in this state. (*Tax Code, Sec. 182.021*)
- Municipal utilities: Any utility owned and operated by any city or town, county, water improvement district or conservation district. (*Tax Code, Sec. 182.026*)
- Co-ops:
 A utility organized under the "Electric Cooperative Corporation Act" is exempt. (*Miscellaneous Tax Rule*. 3.52)





About 1,120,000 results (0.82 seconds)





en.wikipedia.org > wiki > McAllen,_Texas 🔻

McAllen, Texas - Wikipedia

Jump to Demographics - McAllen is about 70 mi (110 km) west of the Gulf of Mexico. As of 2019, McAllen's population was estimated to be 143,268.

County: Hidalgo State: Texas Area code(s): 956 Elevation: 121.4 ft (37.1 m)

Hidalgo County, Texas · Timeline of McAllen, Texas · Category:McAllen, Texas

www.census.gov > quickfacts > mcallencitytexas •

U.S. Census Bureau QuickFacts: McAllen city, Texas

McAllen city, Texas. QuickFacts provides statistics for all states and counties, and for cities and towns with a population of 5,000 or more.

worldpopulationreview.com → us-cities → mcallen-tx-po... ▼

McAllen, Texas Population 2020 (Demographics, Maps, Graphs)

McAllen Demographics. According to the most recent ACS, the racial composition of McAllen was: White: 78.38%; Other race: 16.57%; Asian ...

datausa.io → profile → geo → mcallen-tx ▼

McAllen, TX | Data USA

McAllen, TX is home to a population of 142k people, from which N/A% are citizens. As of N/A, N/A% of McAllen, TX residents were born outside of the country ...

McAllen

City in Texas

McAllen is a city in southern Tex-& Science has interactive exhibit: European paintings. To the south Revival mansion surrounded by v 1930s former post office, the Mc history displays. McAllen's many to large Town Lake. — Google

Points of interest

Quinta Mazatlan	Basilica Of Our Lady of San J	Inte Mus Art

Population elsewhere

Hidalgo County
Edinburg, Texas
Harlingen, Texas
People also search for



TEXAS SALES AND USE TAX RATES – January 2020

Name	Local Code	Local Rate	Total Rate	Name	Local Code	Local Rate	Total Rat
Maud	2019036	.015000	.082500	Meadow	2223029	.010000	.077500
Bowie Co	4019009	.005000		Terry Co	4223001	.005000	
Mauriceville			.067500	Meadowlakes (Burnet Co)			.062500
Orange Co	4181001	.005000		Meadows Place (Fort Bend Co)	2079168	.020000	.082500
Maurin			.067500	Medicine Mound			.067500
Gonzales Co	4089004	.005000		Hardeman Co	4099002	.005000	
Maxdale			.067500	Medina			.067500
Bell Co	4014004	.005000		Bandera Co	4010008	.005000	
Maxey			.067500	Meeker			.067500
Lamar Co	4139004	.005000		Jefferson Co	4123002	.005000	
Maxwell			.067500	Meeks			.067500
Caldwell Co	4028008	.005000		Bell Co	4014004	.005000	
Maydelle			.067500	Megargel	2005041	.010000	.077500
Cherokee Co	4037007	.005000		Archer Co	4005005	.005000	
Mayfield			.077500	Melissa (Collin Co)	2043170	.020000	.082500
Hill Co	4109000	.005000		Melrose (Nacogdoches Co)			.072500
Hill Co ESD 2-A	5109527	.010000		Nacogdoches Co Hosp Dist	5174509	.010000	
Maypearl (Ellis Co)	2070087	.020000	.082500	Melvin	2160024	.010000	.080000
Maysfield			.067500	McCulloch Co	4160006	.005000	
Milam Co	4166000	.005000		McCulloch Co Hosp Dist	5160505	.002500	
МсСоу			.067500	Memphis (Hall Co)	2096014	.020000	.082500
Atascosa Co	4007003	.005000		Menard	2164011	.015000	.082500
Mc Dade			.067500	Menard Co	4164002	.005000	
Bastrop Co	4011007	.005000		Mendoza			.067500
Mc Gregor	2161112	.015000	.082500	Caldwell Co	4028008	.005000	
McLennan Co	4161005	.005000		Menlow			.077500
McAdoo			.067500	Hill Co	4109000	.005000	
Dickens Co	4063004	.005000		Hill Co ESD 2-A	5109527	.010000	
McAllen (Hidalgo Co)	2108056	.020000	.082500	Mentz			.067500
McBeth			.067500	Colorado Co	4045007	.005000	
Brazoria Co	4020006	.005000		Mercedes (Hidalgo Co)	2108038	.020000	.082500
McCamey (Upton Co)	2231029	.015000	.077500	Mercury			.070000
McClanahan			.067500	McCulloch Co	4160006	.005000	
Falls Co	4073002	.005000		McCulloch Co Hosp Dist	5160505	.002500	
McFaddin			.067500	Mereta			.067500
Victoria Co	4235007	.005000		Tom Green Co	4226008	.005000	
McKinney (Collin Co)	2043045	.020000	.082500	Meridian	2018028	.015000	.082500
McLean (Gray Co)	2090029	.020000	.082500	Bosque Co	4018000	.005000	
McLendon Chisholm (Rockwall Co)	2199065	.020000	.082500	Merit			.067500
McMahan			.067500	Hunt Co	4116001	.005000	
Caldwell Co	4028008	.005000		Merkel (Taylor Co)	2221021	.020000	.082500
McNeil			.067500	Mertens	2109117	.010000	.082500
Caldwell Co	4028008	.005000		Hill Co	4109000	.005000	
McNeil (Travis Co)			.072500	Hill Co E5D 2	5109518	.005000	
Austin MTA	3227999	.010000		Mertzon (Irion Co)	2118018	.010000	.072500
McQueeney			.067500	Mesquite (Dallas Co)	2057039	.020000	.082500
		005000			2057039	020000	.082500
Guadalupe Co	4094007	.005000		Mesquite (Kaufman Co)	2037033	.020000	.002300
Guadalupe Co Meador Grove	4094007	.005000	.067500	Mesquite (Kaurman Co) Mexia (Limestone Co)	2147013	.020000	.082500

Electricity Facts Label (EFL) CPL Retail Energy™ Price Protection Plan™ 12 – Fixed American Electric Power - Texas Central Service Area 11/3/2020

	Average Monthly Use	500 k	Wh	1,000 kWh	2,000 kWh	
	Average Price per kWh	12.7	'¢	11.8¢	11.4¢	
	Your actual average pric usage. This price disclo service reflecting all Amer is based on the following:	sure is an rican Electric	example	of the total average	e price for electric	
	Energy Charge:	6.6¢ per kV	٧h			
Electricity Price	Base Charge:	\$4.95				
	American Electric Power - Texas Central Delivery Charges: \$4.27 per month 4.293¢ per kWh					
	The average price per k\ state and local sales taxe					
	You may be subject to a special charge from American Electric Power - Texas Central that is not included in the total average price for electric service. If you are subject to a TDU special charge, you may contact us at 1-866-322-5563 for more information regarding the price and applicability of the charge.					
Other Key Terms and Questions	See Terms of Service d default month-to-month re				olicy, pricing for a	
	Type of Product		Fixed Ra	ate Product		
	Contract Term		12 montl	าร		
	Do I have a termination for fees associated with term service?		Yes, \$13	35.00		
	Can my price change duri contract period?	ing	Yes			
Disclosure Chart	If my price can change, he change, and by how mucl		Your price may vary from the price in the solely to reflect actual changes in TDU D Charges, TDU Surcharges, changes Electric Reliability Council of Texas or Regional Entity administrative fees char loads, or changes resulting fromfederal or local laws or regulatory actions that in new or modified fees or costs that are cour control. Please refer to the Ter Service for more information.			
	What other fees may I be	charged?	listed as bill. Plea Payment	for required, nonred a separate line iten ase refer to the "Pri t Terms," and "Prodi e Terms of Service, on.	n on your monthly cing," "Billing and uct Type" sections	

RESIDENTIAL SERVICE RATE

APPLICABILITY

Applicable to a residential customer in a single dwelling, or in a dwelling unit of a multiple dwelling or residential apartment, for domestic purposes. A residential consumer includes an individually-metered residential unit or dwelling that is operated by a public housing agency acting as an administrator of public housing programs under the direction of the U.S. Department of Housing and Urban Development. This rate is only available to full requirements customers of Texas Gas Service Company, a Division of ONE Gas, Inc.

TERRITORY

The Rio Grande Valley Service Area includes the incorporated areas of Alamo, Alton, Brownsville, Combes, Donna, Edcouch, Edinburg, Elsa, Harlingen, Hidalgo, La Feria, La Joya, La Villa, Laguna Vista, Los Fresnos, Lyford, McAllen, Mercedes, Mission, Palm Valley, Palmhurst, Palmview, Penitas, Pharr, Port Isabel, Primera, Progreso, Rancho Viejo, Raymondville, Rio Hondo, San Benito, San Juan, Santa Rosa, and Weslaco, Texas.

COST OF SERVICE RATE

During each monthly billing period:

A Customer Charge per meter per month of \$17.02 plus

All Ccf @ \$0.53863 per Ccf

OTHER ADJUSTMENTS

<u>Cost of Gas Component:</u> The basic rates for cost of service set forth above shall be increased by the amount of the Cost of Gas Component for the billing month computed in accordance with the provisions of Rate Schedule 1-INC.

<u>Weather Normalization Adjustment:</u> The billing shall reflect adjustments in accordance with the provisions of the Weather Normalization Adjustment Clause, Rate Schedule WNA.

Energy Efficiency Program: Adjustments in accordance with the provisions of the Energy Efficiency Program, Rate Schedule 1EE, if applicable.

Excess Deferred Income Taxes Rider: The billing shall reflect adjustments in accordance with provisions of the Excess Deferred Income Taxes Rider, Rate Schedule EDIT-Rider.

<u>Pipeline Integrity Testing Rider:</u> The billing shall reflect adjustments in accordance with provisions of the Pipeline Integrity Testing Rider, Rate Schedule PIT.

Rate Schedule RCE: Adjustments in accordance with provisions of the Rate Case Expense Surcharge Rider.

Taxes: Plus applicable taxes and fees (including franchises fees) related to above.

CONDITIONS

Subject to all applicable laws and orders, and the Company's rules and regulations on file with the regulatory authority.

ENERGY EFFICIENCY PROGRAM RATE

A. APPLICABILITY

The Energy Efficiency Program ("EEP") rate, calculated pursuant to Rate Schedule EEP, shall apply to the following rate schedules listed below for all incorporated areas served by the Company in its Rio Grande Valley Service Area which includes the incorporated areas of Alamo, Alton, Brownsville, Combes, Donna, Edcouch, Edinburg, Elsa, Harlingen, Hidalgo, La Feria, La Joya, La Villa, Laguna Vista, Los Fresnos, Lyford, McAllen, Mercedes, Mission, Palm Valley, Palmhurst, Palmview, Penitas, Pharr, Port Isabel, Primera, Progreso, Rancho Viejo, Raymondville, Rio Hondo, San Benito, San Juan, Santa Rosa, and Weslaco, Texas.

B. CURRENT EEP RATE

Rate Schedule	Customer Class	*Monthly EEP Rate
10	Residential Service	\$ 0.0292 per Ccf
10	residential Service	\$ 0.0252 per cer
20	G	Ф.О. ОООО C С
20	Commercial Service	\$ 0.0023 per Ccf

<u>Supersedes Rate Schedule Dated</u> October 18, 2017 Meters Read On and After
November 19, 2019
(Billing implementation November 25, 2019)

^{*}The Energy Efficiency Rate will change every three years pursuant to Rate Schedule EEP.

PIPELINE INTEGRITY TESTING (PIT) SURCHARGE RIDER

A. APPLICABILITY

The Pipeline Integrity Testing Surcharge (PIT) rate as set forth in Section (B) below is pursuant to Rate Schedule PIT. This rate shall apply to the following rate schedules of Texas Gas Service Company, a Division of ONE Gas, Inc. in the incorporated and unincorporated areas of the Rio Grande Valley Service Area (RGVSA): 10, 20, 30, 40, T-1, 1Z, 2Z, 3Z, 4Z, and T-1-ENV.

B. PIT RATE

\$0.04128 per Ccf

This rate will be in effect until all approved and expended pipeline integrity testing expenses are recovered under the applicable rate schedules.

C. OTHER ADJUSTMENTS

Taxes: Plus applicable taxes and fees (including franchise fees) related to above.

D. CONDITIONS

Subject to all applicable laws and orders, and the Company's rules and regulations on file with the regulatory authority.

Texas Gas Service Cost of Gas - \$/Mcf November 2020

	November 2020	October 2020	Change from last month	November 2019	Change from last year
Central Texas					
Austin - Inc.	3.8077	3.0789	0.7288	2.9538	\$0.8539
Cedar Park - Inc.	3.8077	3.0789	0.7288	2.9538	\$0.8539
Westlake Hills - Inc.	3.8077	3.0789	0.7288	2.9538	\$0.8539
Sunset Valley - Inc.	3.8077	3.0789	0.7288	2.9538	\$0.8539
Rollingwood - Inc.	3.8077	3.0789	0.7288	2.9538	\$0.8539
Kyle - Inc. Dripping Springs - Inc.	3.8077 3.8077	3.0789 3.0789	0.7288 0.7288	2.9538 2.9538	\$0.8539 \$0.8539
Bee Cave - Inc.	3.8077	3.0789	0.7288	2.9538	\$0.8539
Lakeway - Inc.	3.8077	3.0789	0.7288	2.9538	\$0.8539
Austin, Cedar Park & Westlake - Env.	3.7776	3.1365	0.6411	2.8443	\$0.9333
Kyle/Buda - Env.	3.7776	3.1365	0.6411	2.8443	\$0.9333
Dripping Springs - Env.	3.7776	3.1365	0.6411	2.8443	\$0.9333
	_	_		_	
STX - Inc.	3.8285	3.0957	0.7328	2.9699	\$0.8586
STX - Env.	3.7981	3.1535	0.6446	2.8598	\$0.9383
West Texas					
El Paso - Inc.	3,1609	2.4465	0.7144	2.3569	\$0.8040
Vinton - Inc.	3,1609	2.4465	0.7144	2.3569	\$0.8040
Clint - Inc.	3.1609	2.4465	0.7144	2.3569	\$0.8040
Anthony - Inc.	3.1609	2.4465	0.7144	2.3569	\$0.8040
Socorro - Inc.	3.1609	2.4465	0.7144	2.3569	\$0.8040
Horizon City - Inc	3.1609	2.4465	0.7144	2.3569	\$0.8040
San Elizario - Inc	3.1609	2.4465	0.7144	2.3569	\$0.8040
El Paso, Vinton, Clint, Anthony, Socorro, S.Elizario & Horizon City - Env.	3.1206	2.4465	0.6741	2.3282	\$0.7924
Fort Bliss Dell City - Inc.	3.6090 2.6957	2.7933 1.9925	0.8157 0.7032	2.6910 1.2070	\$0.9180 \$1.4887
Dell City - Inc.	2.6957	1.9925	0.7032	1.2070	\$1.4887
Monahans, Wink, Wickett - Inc.	3.3305	2.5777	0.7528	2.4833	\$0.8472
Barstow - Inc.	3.2880	2.5777	0.7103	2.4833	\$0.8047
Pyote - Inc.	3.3305	2.5777	0.7528	2.4833	\$0.8472
Pecos - Inc.	3.3305	2.5777	0.7528	2.4531	\$0.8774
Thorntonville - Inc.	3.3305	2.5777	0.7528	2.4531	\$0.8774
Pecos, Monahans, Barstow, Wink, Wickett, Thorntonville & Pyote - Env.	3.2880	2.5777	0.7103	2.4531	\$0.8349
Andrews - Inc.	3.2336	2.5027	0.7309	2.4111	\$0.8225
Andrews - Env.	3.1924	2.5027	0.6897	2.3818	\$0.8106
Crane - Inc. Crane - Env.	3.3305 3.2880	2.5777	0.7528 0.7103	2.4531 2.4531	\$0.8774 \$0.8349
McCamey - Inc.	3.3305	2.5777 2.5777	0.7528	2.4833	\$0.8472
McCamey - Env.	3.2880	2.5777	0.7103	2.4531	\$0.8349
North Texas Jacksboro, Bryson, Mineral Wells, Milsap, Graford, Aledo, Hudson Oaks, Willow Park				2.0054	
and Possum Kingdom - Inc.	4.2055	2.8447	1.3608	3.0254	\$1.1801
Jacksboro, Bryson, Mineral Wells, Milsap, Graford, Aledo, Hudson Oaks, Willow Park	4.4040	0.0447	4.0070	2.9702	0. 4047
and Possum Kingdom - Env.	4.1319	2.8447	1.2872		\$1.1617
Breckenridge, Graham - Inc.	4.2774	2.8933	1.3841	3.0771	\$1.2003
Breckenndge, Graham - Env.	4.2026	2.8933	1.3093	3.0210	\$1.1816
Weatherford - Inc.	4.5134	3.1526	1.3608	3.3280	\$1.1854
Weatherford - Env.	4.1319	2.8447	1.2872	2.9702	\$1.1617
Panhandle					
Borger - Inc.	3.2564	2.4137	0.8427	1.9896	\$1.2668
Borger - Env.	3.1619	2.4137	0.7482	1.9248	\$1.2371
Skellytown - Inc.	3.2370	2.3993	0.8377	1.9777	\$1,2593
Skellytown - Env.	3.1431	2.3993	0.7438	1.9134	\$1.2297
RGV - Inc.	3.5001	2.3031	1.1970	2.6791	\$0.8210
RGV - Env.	3.3625	2.3031	1.0594	2.5922	\$0.7703
Galveston - Inc.	3.9069	3.1632	0.7437	4.2772	(\$0.3703)
Bayou Vista & Jamaica Beach - Inc.	3.9069	3.1632	0.7437	4.2772	(\$0.3703)
Galveston & Bayou Vista - Env.	3.8174	3.1632	0.6542	4.2772	(\$0.4598)
Doct Adhum					
Port Arthur Port Arthur, Nederland, Port Neches, Groves, Beaumont - Inc.	4.2143	3.4706	0.7437	3.4428	\$0.7715
Port Arthur, Nederland, Port Neches & Groves - Env.	4.2143	3.4706	0.6542	3.4428 3.4428	\$0.7715
INDICES - Estimated At Beginning of Month	0.0500	2.0046	0.0040	0.4700	#0.0700
Houston Ship Channel Waha EPNG	3.0520	2.0610	0.9910	2.1790	\$0.8730 \$1.1400
Wana EPNG Permian EPNG	1.8010 1.9030	1.1440 1.2760	0.6570 0.6270	0.6520 0.6850	\$1.1490 \$1.2180
San Juan EPNG	2.7730	1.8530	0.9200	1.6310	\$1.1420
TX,OK,Kansas /NNG	3.0730	2.0580	1.0150	2.0090	\$1.0640
, ,				3	7

Need Franchise Fee amounts for these cities:

Travis County Austin 5 % Cameron County Brownsville 5 %
Rio Grande Valley Hot a eity
Harlingen 5 %
La Feria 2 %
Los Fresnos 2 2
Port Isabel 5%
San Benito
Dewitt County Cuero 2% El Paso County Anthony 2.75%
El Paso City 5 %
Fabens Not an incorporated city No Franchise Fee
Hidalgo County Alamo 5 %
Donna 😉 🤌
Edcouch 3 %
Edinburg 57
Elsa 57

Hidalgo

La Joya

McAllen ょる Mercedes 52 Mission North Alamo Not TGS Pharr 5% San Juan 52 Weslaco 5% Caldwell County Luling Jefferson County Port Arthur ケク Parker County * Weatherford . 02846/ocf. (2016) Willacy County Raymondville 4 2

* Weatherford franchise
fee is charged an
volumetric basis. The
rate is ve. calculated
each year base on previous
year veveru and volume.

Utility Rate Gathering Form

Date: 11/12/2020

Housing Agency: Housing Authority of the City of McAllen, TX

	Electricity	Natural Gas	Water	Sewer	Trash
Utility (highlight):	Propane Bottle Gas	Fuel Oil			

Provider Name: Pinnacle Propane

Provider Phone No: 956-425-3669

Provider Contact Name: Katrina

Provider Website:

RL Staff Gathering Data: Rane

Notes:								
Description of Rate or Charge	Monthly Charge	Per Usage Rate	Usage Measure	% Charge (ex: tax)	Summer Months	Winter Months	Tiers/ Consumps	
Fuel Rate		\$2.35	per gal					



(https://www.facebook.com/McAllenPublicUtility) (https://twitter.com/mymcallenpu) (https://mcallenpublicUtility) (https://twitter.com/mymcallenpu)

HOME (HTTPS://MCALLENPUBLICUTILITY.COM/) RESIDENTIAL ✓ COMMERCIAL ✓ DEPARTMENTS ✓ ABOUT US ✓ EDUCATION ✓ WATER QUALITY (HTTPS://MCALLENPUBLICUTILITY.COM/WATER-QUALITY-REPORTS/) CUSTOMER SERVICE ✓

Residential

Rates & Fees

Water Rates (Updated 10/01/19)

WATER RATES & FEES

Base Fee: \$9.95

\$1.45 per 1000 gal. (0-7,999 gal.)

\$1.75 per 1000 gal. (8,000-12,999 gal.)

\$1.95 per 1000 gal. (13,000-17,999 gal.)

\$2.05 per 1000 gal. (18,000+ gal.)

SPRINKLER RATES & FEES

Base Fee: \$9.95 \$1.95 per 1000 gal. All Consumption

SEWER RATES & FEES

Base Fee: \$12.00 \$1.70 per 1000 gal. (0-19,999 gal.) \$2.20 per 1000 gal. (20,000+ gal.) **All Consumption**

RECLAIMED (REUSE) RATES & FEES

Base Fee: \$9.95 \$1.16 per 1000 gal. **All Consumption**

CUSTOMER SERVICE

BUSINESS HOURS

AUTOMATED

(/)

McAllen City Hall 1300 Houston Ave. McAllen, TX 78501 Phone: 956-681-1600 Emergency/After Hrs

Phone:

956.681.1717

(https://twitter.com/mymcalle npu)

(https://www.facebook.com/

McAllenPublicUtility)

Mailing Address: PO Box 280

McAllen, TX 78505-0280

Main Lobby

Customer Service &

Payments

Monday - Friday: 8AM to 5PM

Drive -Thru Payments Only Monday - Friday 7:30AM - 5:30PM **PAYMENTS**

956.681.1600

(Choose option 1) Available 24/7 for Payments

1

Only

Home (https://mcallenpublicutility.com/) Residential Commercial Departments About Us (https://mcallenpublicutility.com/about-mcallen-pu/overview/) Education Water Quality (https://mcallenpublicutility.com/water-quality-reports/) Customer Service

Copyright © 2018. Website Design (http://mpcstudios.com/) and Website Development (http://mpcstudios.com/) by MPC Studios, Inc. (http://mpcstudios.com/)

Sec. 90-76. - Single-family units.

- (a) The monthly rate per bin for the collection and removal of garbage by the city from single-family residences shall be \$14.50.
- (b) If a lot has more than one residential unit including family housekeeping units located thereon, the basic rate set out in this section shall apply to each of such units.
- (c) The rate established by this section shall apply to rooming houses as one unit, unless separate kitchen facilities are made available, in which case, the basic residential rate, as determined in this section shall be charged per kitchen facility.
- (d) A base rate of \$27.54 shall apply to residential customers whose premises are located outside the city's water certificate of convenience and necessity (CCN) service area.
- (e) The city shall make available upon a residential customer's request or through assessment for misuse of recycling bin the use of a second bin for the collection of garbage or trash; the monthly rate for said use shall be \$12.50.

(Code 1966, § 16-41; Ord. No. 1996-57, § X, 8-26-96; Ord. No. 1997-96, § IV, 10-13-97; Ord. No. 1998-91, § 1, 9-28-98; Ord. No. 2001-64, § 1, 9-24-01; Ord. No. 2005-43, § 1, 4-25-05; Ord. No. 2006-103, § 8, 10-9-06; Ord. No. 2008-41, § I, 5-27-08; Ord. No. 2016-44, § I, 7-11-16; Ord. No. 2016-65, § I, 10-10-16; Ord. No. 2018-83, § I, 11-26-18)

Sec. 90-88. - Brush collection rate.

- (a) The monthly rate for the collection and removal of brush and bulky debris by the city from single-family residences shall be based on the front footage of the residential lot as follows:
 - (1) On lots with frontage up to 50 feet\$ 3.24
 - (2) On lots with frontage 51 to 75 feet\$4.86
 - (3) On lots with frontage 76 to 100 feet\$6.49
 - (4) On lots with frontage 101 to 150 feet\$8.11
 - (5) On lots with frontage 151 to 200 feet\$10.70
 - (6) On lots with frontage over 200 feet\$15.89
- (b) The monthly rate for the collection and removal of brush and bulky debris by the city from commercial, industrial, multifamily (apartments, duplexes, triplexes, quads, condominiums, townhouses), mobile homes and/or travel trailer parks shall be \$2.50 per month per unit.

(Ord. No. 2006-103, § 8, 10-9-06; Ord. No. 2008-41, § I, 5-27-08; Ord. No. 2012-14, § I, 2-27-12; Ord. No. 2016-44, § I, 7-11-16)

Sec. 90-89. - Recycling fee for residential units.

In addition to any other charges provided for in this chapter there shall be charged to every residential unit an amount equal to \$2.00 for the purposes of funding the operation of the city's recycling services. Such charge shall be reviewed by the board of commissioners from time to time, in relationship to the cost of the city's mandatory recycling program and the revenues derived there from.

(Ord. No. 2008-41 § 1, 5-17-2008; Ord. No. 2008-41, § I, 5-27-08; Ord. No. 2012-14, § I, 2-27-12)

Utility Rate Gathering Form

Date: 11/12/2020

Housing Agency: Housing Authority of the City of McAllen, TX

	Electricity	Natural Gas	Water	Sewer	Trash
Utility (highlight):	Propane Bottle Gas	Fuel Oil			

Provider Name: McAllen Public Utility

Provider Phone No: 956-681-4000

Provider Contact Name: Martha

Provider Website: www.mcallen.net

RL Staff Gathering Data: Rane

Notes:								
Description of Rate or Charge	Monthly Charge	Per Usage Rate	Usage Measure	% Charge (ex: tax)	Summer Months	Winter Months	Tiers/ Consumps	
Sales Tax				8.25%				

CURRENTLY ADOPTED SECTION 8 UTILITY ALLOWANCES

Allowances for Tenant-Furnished Utilities and Other Services

Previous Editions are Obsolete

U.S. Department of Housing and Urban Development

Office of Public and Indian Housing

OMB approval No. 2577-0169 (exp. 04/30/2018)

ref. Handbook 7420.8

Locality: Housing Authority of the City of McAllen, TX Utility of Service			units	.RG Apartm	ent 5+	Date: 2020	
			<u> </u>	Monthly Dolla	es		
		O BR	1 BR	2 BR	3 BR	4 BR	5 BR
Space Heating	a. Natural Gas	2	2	2	3	3	4
	b. Bottle Gas	0	0	0	0	0	0
	c. Electric	6	7	7	8	9	10
	d. Electric Pump	2	2	3	3	3	3
	e. Oil/Coal /Other	0	0	0	0	0	0
Cooking	a. Natural Gas	4	5	6	7	7	8
	b. Bottle Gas	1	1	1	1	1	1
	c. Electric	6	7	9	11	12	13
	d. Oil/Coal /Other	0	0	0	0	0	0
Other Electric		29	33	41	48	56	63
Air Conditioning		14	16	25	34	42	51
Water Heating	a. Natural Gas	10	11	12	13	15	18
	b. Bottle Gas	0	0	0	0	0	0
	c. Electric	12	14	20	23	26	29
	d. Oil/Coal /Other	0	0	0	0	0	0
Water		14	14	16	19	21	23
Sewer		15	15	15	15	15	15
Trash Collection		18	18	18	18	18	18
Range/Microwave	e	10	10	10	10	10	10
Refrigerator		15	15	15	15	15	15
Other-Specify		6	6	6	6	6	6
	llowances To be used by the fa		lowances.	Utility o	Utility or Service Per		
-	v for the actual unit rente			Heating			
				Cooking			
Name of Family				Other Electric			
				Air Conditioning			
Address of Unit				Water Heating Water Heating		-	
				Sewer			
				Trash Collection			
				Range/Microwave			
				Refrigerator			
Number of Bedroor	ns			Other	-		
				Total			

Notes: Hibiscus, Parklane (Avocet Ave), 2300 Iris Ave, Daffodil Ave. Migica, El Camino, 2300 N 13th st. (Ruben), 1901 Japoncia Ave, Lazarro Apartments (Downtown 16th, 15th, 11th) Nolana, 1100 Beech, 1117 Primrose, Quince Apartments

Page 1 of 1

Allowances for Tenant-Furnished Utilities and Other Services

U.S. Department of Housing and Urban Development

Office of Public and Indian Housing

OMB approval No. 2577-0169 (exp. 04/30/2018)

Locality: Housing Authority of the City of			Unit Type: Low Rise			Date:	
McAllen, TX Utility of Service			Apartments (2 - 4 Units)				2020
				Monthly Dolla	es		
		O BR	1 BR	2 BR	3 BR	4 BR	5 BR
Space Heating	a. Natural Gas	2	2	2	3	3	4
	b. Bottle Gas	0	0	0	0	0	0
	c. Electric	9	10	11	12	13	13
	d. Electric Pump	3	4	4	4	4	5
	e. Oil/Coal /Other	0	0	0	0	0	0
Cooking	a. Natural Gas	5	6	7	7	8	10
-	b. Bottle Gas	1	1	1	1	1	1
	c. Electric	6	7	9	11	11	13
	d. Oil/Coal /Other	0	0	0	0	0	0
Other Electric		30	33	44	54	64	74
Air Conditioning		14	16	25	34	42	50
Water Heating	a. Natural Gas	10	12	14	15	18	19
	b. Bottle Gas	0	0	0	0	0	0
	c. Electric	12	14	19	23	26	29
	d. Oil/Coal /Other	0	0	0	0	0	0
Water		14	14	16	19	21	23
Sewer		15	15	15	15	15	15
Trash Collection		18	18	18	18	18	18
Range/Microwave	ρ	10	10	10	10	10	10
Refrigerator		15	15	15	15	15	15
Other-Specify		6	6	6	6	6	6
Actual Family Allowances To be used by the family to compute a				Utility o	Service	Per Month Cost	
Complete below for the actual unit rented				Heating			
complete selon	VIOLENCE ACCOUNT WITH CALLED		Cooking				
Name of Family				Other Electric			
				Air Conditioning			
Address of Unit				Water Heating Water Heating			
Address of Offic				Sewer			
				Trash Collection			
				Range/Microwave			
			Refrigerator				
Number of Bedroor	ns			Other			
				<u> </u>			
				Total			
			,			form HI	JD-52667 (04/1

Apartment City (29th -32nd (Vine, Daffodil) Moffits, Mark Lee, 300 South & North 28th Street, El Patrimonio, Padre de Vida, Maple Manor, Sunset Gardens, Ivy Terrace